# SPOT MAPPING

Enhanced Mapping Interface

- · Maximize the value of your SPOT
- · Store more than 50 points on map
- · Create and share your journey with friends and family via email or social media

S SPOT



# SPOT TRACE SPECIFICATIONS

**HEIGHT:** 6.83 cm **WIDTH:** 5.13 cm

THICKNESS: 2,14 cm

-30° C to 60° C (-22° F to 140° F)

#### **HUMIDITY RATED:**

MIL-STD-810F, Method 507.3, 95% to 100% cond.

**VIBRATION RATED:** Per SAE J1455

**IMPACT, DUST AND WATER RESISTANT: 1P67** 

(Sold separately)

The SPOT Trace Waterproof DC Power Cable provides a secure power connection between your SPOT Trace and a DC power source. With the SPOT Trace Waterproof DC Power Cable, you don't have to worry about replacing batteries or moisture interference.

**WEIGHT:** 87.9 g (3.1 oz)

#### **OPERATING TEMP:**

#### **OPERATING ALTITUDE:**

-100 m to +6,500 m (-328 ft to 21,320 ft)

# SPOT TRACE WATERPROOF DC POWER CABLE

# SPOT TRACE

SATELLITE TRACKING DEVICE

TRACK ANYTHING. ANYTIME. ANYWHERE.™



**DON'T LET YOUR MOST VALUABLE ASSETS DISAPPEAR WITHOUT A TRACE.** 



To find out more about what your SPOT can do for you, visit

SPOT PRODUCT FAMILY

**SPOT X®** 

2-WAY SATELLITE MESSENGER

**SPOT GEN4**" SATELLITE GPS MESSENGER

with Bluetooth" wireless technology

FINDMESPOT.EU

© 2024 SPOT LLC. All Rights Reserved. All SPOT products described on FindMeSPOT.com are the products of SPOT LLC and its affiliates, which are not affiliated in any manner with Spot Image of Toulouse, France or Spot Image Corporation of Chantilly, Virginia.



EVEN WHEN YOU'RE **OUTSIDE OF** MOBILE RANGE.



# SPOT TRACE COVERAGE MAP





FRINGE COVERAGE

# **SPOT TRACE**

SPOT Trace offers advanced tracking for anything. Instantly receive a text or email when your most valuable assets move, or follow them on SPOT's cloud-based mapping in near real-time from your smartphone, computer or tablet. Because **SPOT Trace** uses 100% satellite technology, it can communicate anytime from some of the most remote locations around the world

# WHY SPOT TRACE?



# You earned it. LET SPOT TRACE PROTECT IT.

- · Receive text/email messages when movement is detected
- · Monitor assets in near real-time using SPOT Maps
- Satellite technology tracks beyond the reach of traditional cellular coverage
- Select from 2½, 5, 10, 30, or 60 minute tracking intervals depending on service plan
- · Compact & easy to install

# **DEVICE FEATURES**

### TRACKING

View your asset's GPS coordinates online in near real-time.

### **MOVEMENT ALERTS**

Receive a notification when SPOT Trace's

### **POWER OFF MESSAGE**

Receive a notification if SPOT Trace is powered off.

### LOW BATTERY MESSAGE

Receive a notification when SPOT Trace's batteries are low.

### **STATUS MESSAGE**

## SPOT SERVICES

### **BASIC SERVICE PLAN**

An active service plan is required for all SPOT products. SPOT Trace automatically sends an alert with your asset's GPS coordinates when movement is detected. View the asset's GPS coordinates anytime online. Basic Service allows you to customize your SPOT Trace to track every 5, 10, 30, or 60 minutes. Customize your device's dock mode, movement alert, status, low battery and power off settings.

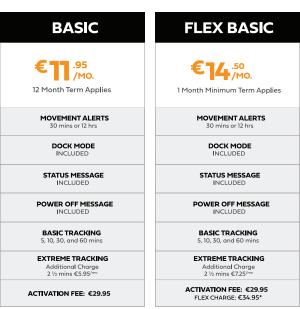
**ADVANCED TRACKING** 

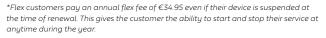
**SPOT TRACE** has you covered

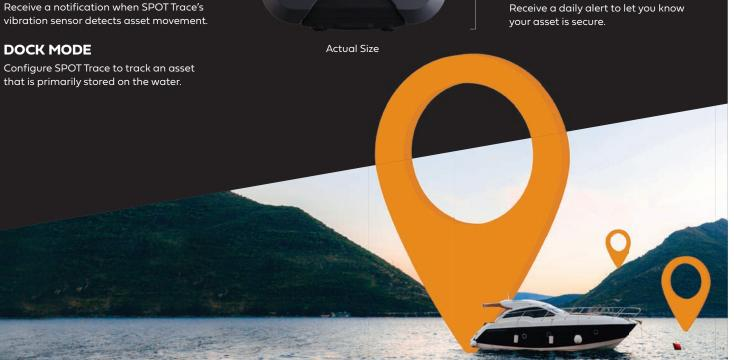
when it comes to monitoring your

FOR ANYTHING.

most valuable assets.







5.13 cm